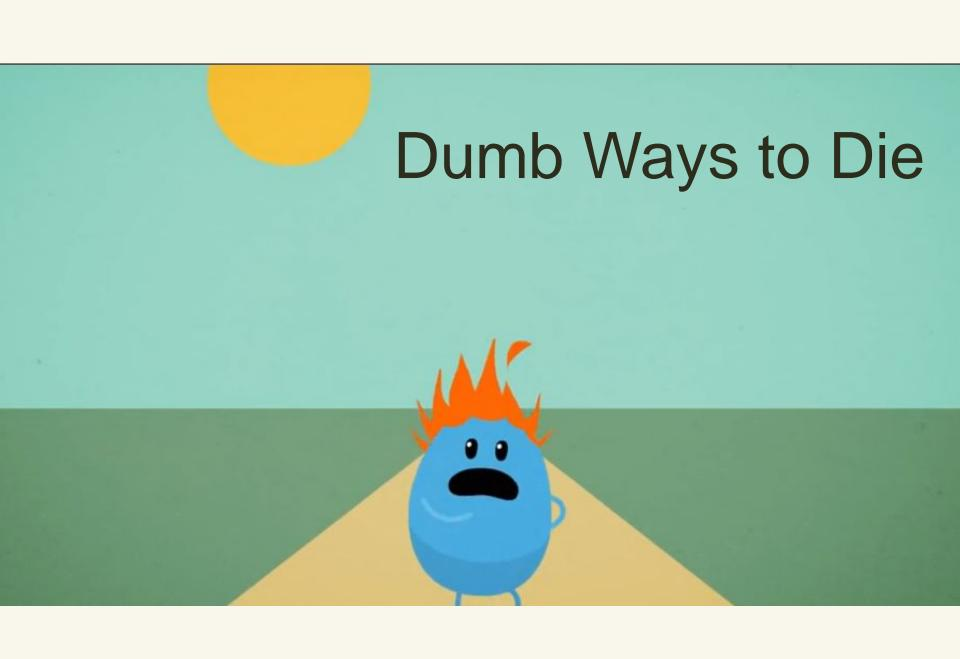
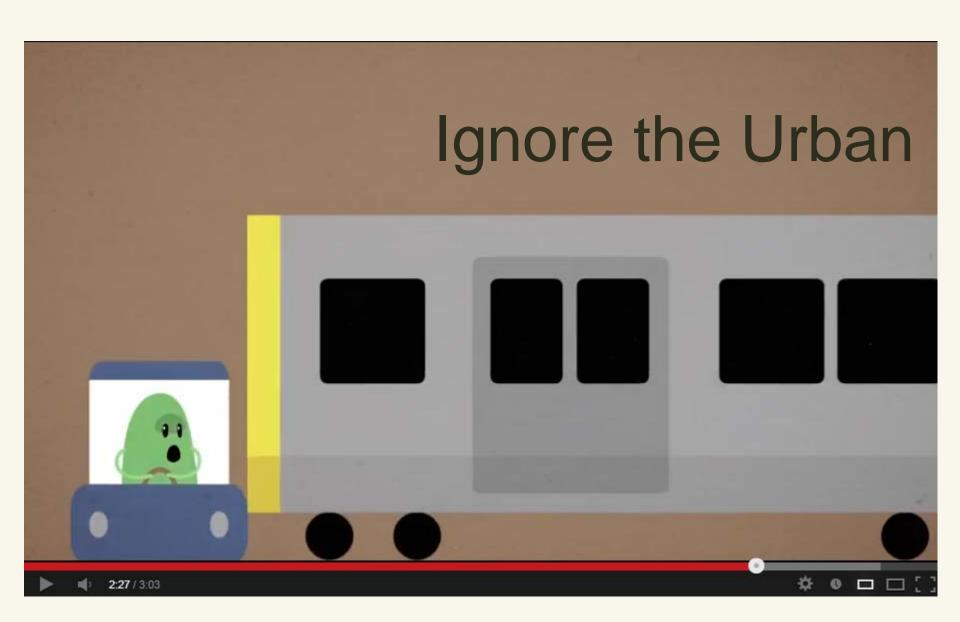
The Intertwine Alliance

Where Parks and Conservation Leaders
Collaborate








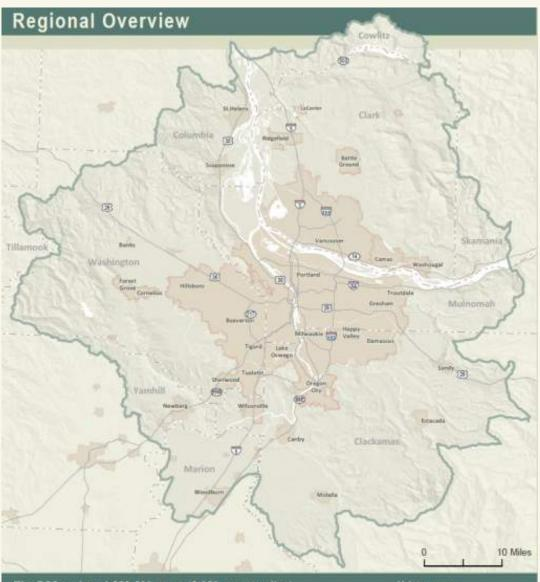






Comparing land covers: 5m vs. 30m





The RCS region: 1,829,500 acres (2,850 square miles)

Oregon (1,334,800ac / 73% of RCS)

- Clackamas County (458,000ac / 25% of RCS)
- Columbia County (102,400ac / 5.6% of RCS)
- Marion County (69,300ac / 3.8% of RCS) Multnomah County (228,400ac / 12.5% of RCS)
- Tillamook County (708ac / 0.01% of RCS) Washington County (412,208ac / 22.5% of RCS)
- Vandrill County (61,800ac / 3.5% of RCS)

Washington (494,700ac / 27% of RCS)

- Clark County (395,100ac / 21.6% of RCS)
- Columbia County (57,890ac / 3.2% of RC5)
- Skamania County (41,800ac / 2.3% of RCS)

Urban areas (372,500ac / 20% of RCS)

within Oregon (284,000ac / 15.5% of RCS)

within Washington (88,500ac) / 4.8%

Go It Alone



Leadership Continuum

Authoritative
Leadership

Collaborative
Leadership

Consultative
Leadership

Leadership Continuum



90 Partners and Growing

Sustaining Partners Bullitt Foundation • Clean Water Services • Friends of Outdoor School • KEEN Footwear • Koch Landscape Architecture • Metro • Moda Health • Trackers Earth • TriMet • Walker

Macy Full partners 40 Mile Loop Land Trust • Audubon Society of Portland • Bike Gallery • City of Forest Grove • City of Lake Oswego • City of Oregon City • City of Portland Bureau of Environmental Services • City of Tigard • City of West Linn • Columbia Land Trust • Columbia Riverkeeper • Columbia Slough Watershed Council • Columbia Sportswear • Cycle Oregon • Depave • East Multnomah Soil and Water Conservation District • Ecology in Classrooms and Outdoors • Forest Park Conservancy • Friends of Baltimore Woods • Friends of Clark County • Friends of Gateway Green • Friends of Marquam Nature Park • Friends of Ridgefield National Wildlife Refuge • Friends of Terwilliger • Friends of The Columbia Gorge • Friends of Trees • Friends of Tryon Creek • Gray Family Foundation • Gresham Area Chamber of Commerce & Visitor Center • Hillsboro Parks and Recreation • Hoyt Arboretum Friends • Johnson Creek Watershed Council • Kaiser Permanente • Lango Hansen Landscape Architects • Leach Botanical Garden • Lower Columbia River Estuary Partnership • Mayer/Reed • National Park Service • North Clackamas Parks and Recreation District • Northwest Trail Alliance • npGreenway • OBEC Consulting Engineers • Oregon Department of Forestry • Oregon Parks and Recreation Department, Valleys • Oregon Zoo • Parks Foundation of Clark County • Portland Children's Museum • Portland General Electric • Portland Office of Healthy Working Rivers • Port of Portland • Portland Parks and Recreation • Portland Parks Foundation • Remmers Consulting • Rewild Portland • Sauvie Island Center • Sauvie Island Conservancy • SOLVE • South Park Unitarian Universalist Fellowship • SWTrails PDX • The Trust for Public Land • ThinkShout • Tualatin Hills Park & Recreation District • Tualatin Riverkeepers • Urban Greenspaces Institute • U.S. Fish and Wildlife Service • Vancouver-Clark Parks and Recreation • Vancouver Watersheds Alliance • West Multnomah Soil and

Water Conservation District • Westside Economic Alliance • Willamette Riverkeeper Contributing

Partners Alta Planning & Design • Bicycle Transportation Alliance • City of Gresham • City of Wilsonville • Climate Solutions • Goundwork Portland • GreenWorks • KPFF Consulting Engineers • PBS Engineering and Environmental • Portland Garden Club • Vigil-Agrimis, Inc.

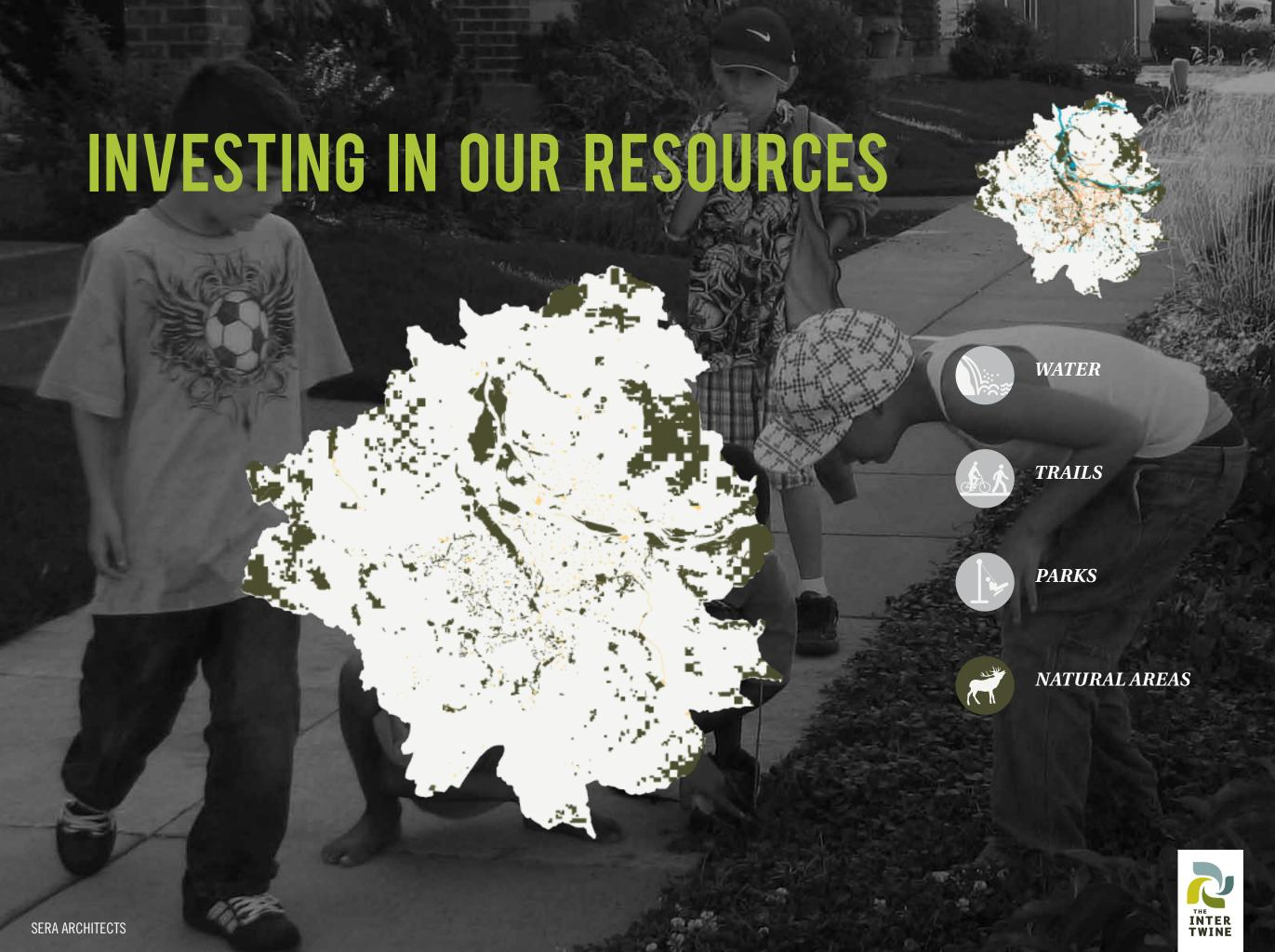
Treat Sums as Parts

















Aspire to Conventionality





The Intertwine Alliance

www.TheIntertwine.org





